

අංක 2,276 - 2022 අපේල් මස 12 වැනි අඟහරුවාදා - 2022.04.12

No. 2,276 – TUESDAY, APRIL 12, 2022

(Published by Authority)

PART IV (B) — LOCAL GOVERNMENT

(Separate paging is given to each language of every Part in order that it may be filed separately)

PAGE

	TAGE
Posts - Vacant	
Examinations, Results of Examinations, &c.	
Notices - calling for Tenders	
Local Government Notifications	 594
By-Laws	

	FAGE
Notices under the Local Authorities Elections Ordinance	
Revenue & Expenditure Returns	
Budgets	
Miscellaneous Notices	

IMPORTANT NOTICE REGARDING ACCEPTANCE OF NOTICES FOR PUBLICATION IN THE WEEKLY "GAZETTE"

ATTENTION is drawn to the Notification appearing in the 1st week of every month, regarding the latest dates and times of acceptance of Notices for publication in the weekly *Gazettes*, at the end of every weekly *Gazette* of Democratic Socialist Republic of Sri Lanka.

All Notices to be published in the weekly *Gazettes* shall close at 12.00 noon of each Friday, two weeks before the date of publication. All Government Departments, Corporations, Boards, etc. are hereby advised that Notifications fixing closing dates and times of applications in respect of Post-vacancies, Examinations, Tender Notices and dates and times of Auction Sales, etc. should be prepared by giving adequate time both from the date of despatch of notices to Govt. Press and from the date of publication, thereby enabling those interested in the contents of such notices to actively and positively participate please note that inquiries and complaints made in respect of corrections pertaining to notification will not be entertained after **three months** from the date of publication.

All Notices to be published in the weekly *Gazette* should reach Government Press two weeks before the date of publication *i.e.* Notices for publication in the weekly *Gazette* of 06th May, 2022 should reach Government Press on or before 12.00 noon on 22nd April, 2022.

Electronic Transactions Act, No. 19 of 2006 - Section 9

"Where any Act or Enactment provides that any proclamation, rule, regulation, order, by-law, notification or other matter shall be published in the Gazette, then such requirement shall be deemed to have been satisfied if such rule, regulation, order, by-law, notification or other matter is published in an electronic form of the Gazette.".

> GANGANI LIYANAGE, Government Printer.

Department of Govt. Printing, Colombo 08, 01st January, 2022. This Gazette can be downloaded from www.documents.gov.lk



593 - B 82334 - 5,403 (04/2022)

Local Government Notifications

KIRINDA PUHULWELLA PRADESHIYA SABHAWA

Notice under section 24 "2" of Pradeshiya Sabha Act No. 15 of 1987

AS per the Section 24 of Pradeshiya Sabha Act No. 15 of 1987 Southern Province, Matara District, Kirinda Puhulwella Pradeshiya Sabhawa was hereby notified that the Road mentioned in the schedule below is published as a Kirinda Puhulwella Pradeshiya Sabha owned road.

02. If the road published marked through any land and the owners of the land can produce their objections if any within one month time after day of this Gazette Notification to confirm their ownership as per sections 24" 2" of Pradeshiya Sabha Act No. 15 of 1987.

03. I hereby noticed that the road mentioned in the schedule will be accept as Kirinda Puhulwella Pradeshiya Sabha owned public road and rule, if fail to submit the objections within the such period about this notice.

SANATH HETTIARACHCHI, Chairman, Kirinda Puhulwella Pradeshiya Sabhawa.

Date 28th, March, 2022. Office of Kirinda Puhulwella Pradeshiya Sabhawa.

No.	Name of the road	Grama Niladhari Division	Start	End	Land in the left side	Land in the right side	Length of the road	Width of the road
1	From Bam- barawelketiya Main Road to Mr. Louis' house	Walakan- da West	Bam barawelke tiya Main Road	Galpoththahe- na	 Land of Mr. K. David Land of Mr. A. Dayanan- da Land of Mr. D. K. Ariyasena 	Land of Mr. R. A. Sirisena Land of Mr. A. Dayananda	90 m	12" - 0" (3.65m)
2	Road start at Galadola bridge of Pu- wakgahahena road and runs towards Gor- akagahawatta	Walakan- da West	From Gal- adola bridge of Puwakga- hahena road	Land Gorakag- ahawatta	 Galadola reserve Land of K. Andiris Appu Land of Mr. M. G. Sal- win Brook re- serve 	 Land of Mr. Adwin Land of K. Andiris Appu Land of M. G. Nishantha Land of M. G. Samantha Land of Mr. M. G. Pe- mawathi Gorakagaha- watta land 	585m	12" 0" (3.65m)

ROADS PROPOSED TO REGISTER IN 2021

No.	Name of the road	Grama Niladhari Division	Start	End	Land in the left side	Land in the right side	Length of the road	Width of the road
3	Malwathugo- da Kongaha- watta road	Mal wathugo- da	Malwathu- goda Kahawinna road	Kongahawatta	 Land of Mr. H. U. Eran- da of Kong- ahawatta Land of Mr. H. U. Indika Kumara 	 Kongahahena land Land of Mrs. V .M .P. Chin- thamani Ama- rasiri 	25m	10" - 0" (3m)
4	Malwathu- goda Keta- godawatta road	Mal wathugo- da	Kamburupi- tiya Kirinda main road		 Land of Nandasiri Jayasekara of Sittarage- dara Land of Mrs. Nalani Wijedeera Land of Mr. Ajith Ku- mara 	 Land of Mr. S. Wimalagun- aweera Land of Mr. Chandra- siri Wimalagu- nasekara Land of Mr. Jagath Manju- la Egodawith- arana Wimala- gunasekara Land of Mrs. Nalani Wi- jedeera Land of Mr. Neel Wimala- gunasekara Land of Mr. Jagath Wimalagu- nasekara 	286m	12" - 0" (3.65m)
5	Byroad of Watukolakan- da North Ge- gawadeniya Aramba	Watuko- lakanda North	10th Milepost Ilukhenago- da Road at Hakmanage- dara shop	Aramba land	Aramba land of Mr. H. K. Hemapala	 Aramba land of Mr. H. K. Wimalasena Aramba land of Mr. H. K. Nagitha 	60 m	10"-0" (3m)
6	Shortcut to Health Cen- ter of Bam- barawelketiya main Road	Walakan- da East	Bajankele main road	Bam barawelketiya main road	 Government land Pradeshiya Sabha Cem- etery land 	 Government land Pradeshiya Sabha ceme- tery land 	292m	20" -0" (6)
7	Meegaha watta road of Owitigamuwa South	Owiti gamuwa South	10th Mile- post Dewal- amulla road	At Meegaha- watta Mr. D. P. Shantha's house	 Land of Mr. Sarath Gu- nasekara Land of Mrs. D. P. Seetha 	 Land of Mr. Sarath Gu- nasekara Land of Mrs. D. P. Seetha Land of Mee- gahawatta Mr. D. P. Sarath 	76m	10"-0" (3m)

No.	Name of the road	Grama Niladhari Division	Start	End	Land in the left side	Land in the right side	Length of the road	Width of the road
8	Thekkawatta Pengirihena Gedara road	Owitiga muwa South	10th Mile- post Dewal- amulla road		 Land of Mrs. R. A. Kusu- mawathi's Gammedde- gewatta land of Mr. S. K. G. Gnanathila- ka's Gammedde- gewatta Land of Mrs. Kanthiriyage Leelawathi Pengirihena land 	 land of Mr. Ibarkanatta Patrick Land of Mrs. Wimalawathi Land of Mr. G. V. G. Wimaladasa 	53m	12"-0" (3.65m)
9	Naigalkanda road of Owit igamuwa South	Owiti gamuwa South	10th Mile- post Dewal- amulla road	Land of Mr. Ariyasena of No. 11, Nai galkanda	 Land of Mr. Gunapala Hettiarach- chi Land of Mrs. De- nagamage Kanthi Land of Mr. Lesly Alaha- koon Land of Mr. Nandasiri 	 Illangawatta land Pattinigewatta land 	250m	12"-0" (3.65m)
10	Welangoda Road, Kot tawaththa Gedara Road	Owiti gamuwa North	Welangoda road	Kottawatta Land	01. Kanuke- timulla pad- dy field 02. Diyarapa Liyadda paddy field 03. Kottawath- tha Gedara Land	Wadi Gedara	52m	8" - 0 (2.45m)
11	Andiyakanda Watta Road	Kirinda Magin Ihala Central	Puwakgaha Maditta Syl- van road		01. Andiya- kanda Watta Land 02. Siripala Chandanay- aka 03. Land of Mr. Kodith- uwakku. 04. Land of Mrs. T. K. Chandra	 01. Adiyawathth gedara Land of Mr. Day- awansha 02. Land of Mr. Ruwanpathi- rana. 03. Land of Mr. Piyasena 	692m	3.65m

No.	Name of the road	Grama Niladhari Division	Start	End	Land in the left side	Land in the right side	Length of the road	Width of the road
					05. Land of Mr. Wannia- rachchi 06. Land of Mr. Samara- koon 07. Land of Mr. Piyase- na 08. Chandana Rathnayaka			
12	Mahagadara road	Hetti- yawala North	Karayal- Kanatta Temple Road	Kesalwatta Land (Belong- ing to Hakma- na Pradeshiya Sabha	01. Land of Mr. Rubas- inghe	01. Land of Mr. Parana Hew- age Sunil	80m	12'
13	The rest of the Jambugas Deniya De- mataketiyahe- na road	Naradda	Jambugas Deniya De mataketiyah- ena Road	Thunkuttuhena Land	01. Land of Mr. Hewa Gamage Wimaladasa.	 01. Land of Mr. Hewa Gamage Wimaladasa. 02. Land of Mr. Hewa Gamage Shiwantha Sanjiwa 	117m	12"
14	Guru Gedara Cross Road	Naradda	Gangodag ama Kara- thota Hetti- yawala Road	Guru Gedara Land	01. Land of Mr. Naku- lugamuwa Gamage Chandradasa 02. Land of Mr. Nimal Gamage 03. Land of Mr. Piyase- na Gamage	 01. Land of Mr. Nikila Mal- inga 02. Land of Mr. Nimal Gam- age 03. Land of Mr. Piyasena Gamage 	60m	12"
15	Goluwadeni- ya Mawatha	Gal Kan- dah	Prajashala Mawatha	Goluwadeniya Lakmini House	01. Land of Mr. Gamini Kulasinghe 02. Land of Mr. Budika Kulasinghe	01. Land of Mr. Dimuthu Sadaruwan 02. Land of Mr. Sarath Kulas- inghe	97m	12'

04-195

RAMBUKKANA PRADESHIYA SABHA

Section 24 of Pradeshiya Sabha Act, No. 15 of 1987

IT is hereby notified that as per the resolution adopted at general meeting held on 26.11.2019 by Rambukkana Pradeshiya Sabha in Kegalle District, in terms of section 24 of Pradeshiya Sabha Act, No. 15 of 1987, following roads situated in the limit of Rambukkana Pradeshiya Sabha are declared as roads belonged to Rambukkana Pradeshiya Sabha and as per the consent given by the land owners concerned in writing to the Pradeshiya Sabha and as per the corresponding length and width of the roads.

It is further notified that if any objection is raised by the general public concerned on widening of these roads, objections indicating the reason thereon should be submitted in writing to the Pradeshiya Sabha with two copies within 30 days from the date on which this notice is published in the *Gazette*, If no objection is submitted in the specified period, such roads will be administered as the roads belonged to the Pradeshiya Sabha as per the corresponding length and width of the roads, considering the roads as a property of Pradeshiya Sabha.

E. M. A. N. B. Handagama, Chairman, Rambukkana Pradeshiya Sabha.

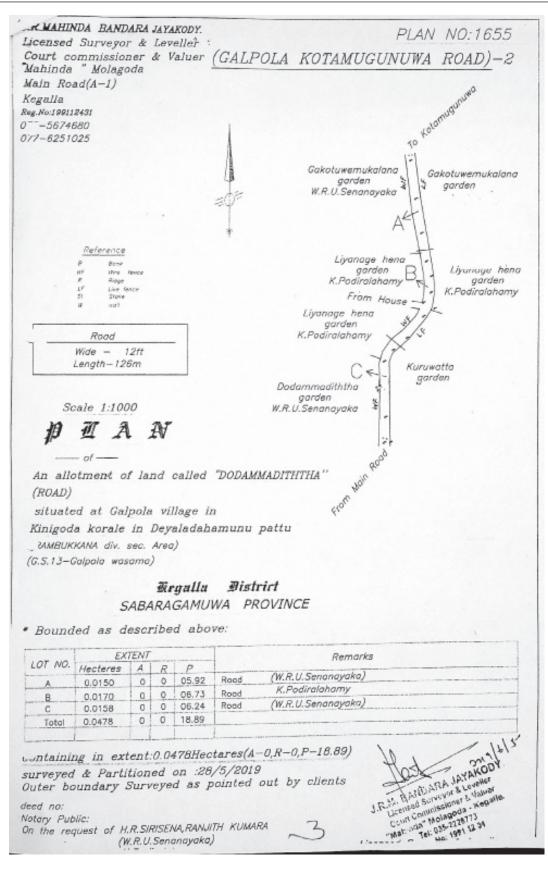
At the Office of Rambukkana Pradeshiya Sabha, 04th December, 2019.

Road Description :

	Length 126 Meters (414 feet)	Width: - 03.66 Meters (12 Feet)
Division	- Remaining part of Galpola Kotamugunu - Galpola	
The Start The End	Place of unregistered Road (Close to larBoundary of land of Mr. H. R. U. Senan	-

Remaining part of Galpola Kotamugunuwa Road starting from the place of unregistered Road (Close to land Mr. H. R. Upali Senanayaka) bounded on the left by the Thennapitahena (Dodammadiththahena) claimed by H. R. U. Senanayaka, Liyanagahahena claimed by K. Podiralahamy, Galkotuwe Mukalana claimed by H. R. U. Senanayaka.

And, bounded on the right by Thennapitahena (Dodammadiththahena) claimed by H. R. U. Senanayaka, Liyanagehena claimed by K. Podiralahami, Galkotuwe Mukalana claimed by H. R. U. Senanayaka.



500	IV(ආ) කොටස -	ĝ c	ංකා පුජාතාන්තික	සමාජවාදී ජනරජයේ ගැ	සට් පතුය - 2022.04.12
	Part IV (B) - GAZETTE	OF T	THE DEMOCRATIC	SOCIALIST REPUBLIC	OF SRI LANKA – 12.04.2022

Road Description :

	Length 365 Meters (1198 feet)	Width 03.66 Meters (12 Feet)
Name of the Road Division	- Kubaldiwa Boraluwa Road - Kubaldiwela	
The Start	- Close to house of M. M. Sandamali	Chathurika of Boraluwa Road
The End	- Close to land of Mr. H. S. S. Karuna	arathna

Boraluwa Road starting from the house of M. M. Sandamali Chathurika Samarasinghe, bounded on the left by the lands of Boraluwe Mukalana claimed by M. M. Sandamali Chathurika Samarasingha, Lot Nos. 2, 6 of Boraluwe Mukalana claimed by M. M. Sandamali Chathurika Samarasingha, Lot No. 4 of Boraluwa Mukalana claimed by M. P. S. P. Ariyarathna, Lot No. 08 of Boraluwe Mukalana claimed by G. N. D. Rathnayaka, Boraluwahena claimed W. Palitha Rohana Sirimanna, Lot No. 15, 12 of Boraluwe Mukalana claimed by N. N. Thilakarathna, Lot No. 16 of Boraluwe Mukalana claimed by W. A. S. Bogahalanda, Lot No. 08 of Boraluwe Mukalana claimed by A. A. Palitha Wijerathna.

And, bounded on the south by Boraluwe Mukalana claimed by A. S. P. W. M. P. Kumari, Lot Nos. 03, 05 of Boraluwe Mukalana claimed by Kaushalya Wijerathna, Lot No. 07 of Boraluwe Mukalana claimed by G. G. Ensa Nona, Lot No. 09 of Boraluwe Mukalana claimed by W. A. Priyangika Damayanthi Weerasuriya, Lot Nos. 11, 13 of Boraluwe Mukalana claimed by H. M. A. S. Herath, Lot No. 14, 17 of Boraluwe Mukalana claimed by K. Samanthi Senani Debatapitiya, Lot No. 07 of Boraluwe Mukalana claimed by H. Suranga Sampath Karunarathna.

6(

PIAN NO:1778 3: R. MAHINDA BANDARA JAYAKODY. Licensed Surveyor & Leveller Court commissioner & Valuer " "Mahinda " Molagoda Main Road(A-1) (BORALUWA MUKALANA ROAD) Kegalla Reg.No:199112431 035-5674680 077-6251025 40 EC Boraluwa Mukalana Road Wide- 12ft Length-365m Reference Bank Live fence 11 eront building (ive fance Stoke 128 Scale 1:1000 AN L - 01 ----An allotment of land called "BORALUWA MUKALANA" situated at KUMBALDIWELA village in Kinigoda korale in Deyaladahamunu pattu (Rambukkano div. sec. Area) (:13-kumbaldewela wasama) at and in District Kegalla SABARAGAMUWA PROVINCE * Bounded as described above: Length Wide LOT EXTENT Remarks P NO. Hecteres A R 365M 12H Road 0,0720 0 0 28.45 BORALUWA A 2019/110 ontaining in extent :0.0720hectares(A-0,R-0,P-28.45) J.R.M. BANDARA JAYAKODY Ucenard Surveyor & Leveller surveyed & Partitioned on :27/6/2019 Outer boundary Surveyed as pointed out by clients un Commiss 13281(201 04-3521 deed no. 5 Licensed Surveyer Notary Public: On the request of MASA Advantage 43

04-352/1

RAMBUKKANA PRADESHIYA SABHA

Section 24 of Pradeshiya Sabha Act, No. 15 of 1987

IT is hereby noticed that as per the resolution adopted at general meeting held on 10.03.2020 by Rambukkana Pradeshiya Sabha in Kegalle District, in terms of Section 24 of Pradeshiya Sabha Act, No. 15 of 1987, following roads situated in the limit of Rambukkana Pradeshiya Sabha are declared as roads belonged to Rambukkana Pradeshiya Sabha and as per the consent given by the land owners concerned in writing to the Pradeshiya Sabha and as per the corresponding length and width of the roads.

It is further notified that if any objection is raised by the general public concerned on widening of these roads, objections indicating the reason thereon should be submitted in writing to the Pradeshiya Sabha with two copies within 30 days from the date on which this notice is published in the *Gazette*, If no objection is submitted in the specified period, such roads will be administered as the roads belonged to the Pradeshiya Sabha as per the corresponding length and width of the roads, considering the roads as a property of Pradeshiya Sabha.

E. M. N. A. N. B. HANDAGAMA, Chairman, Rambukkana Pradeshiya Sabha.

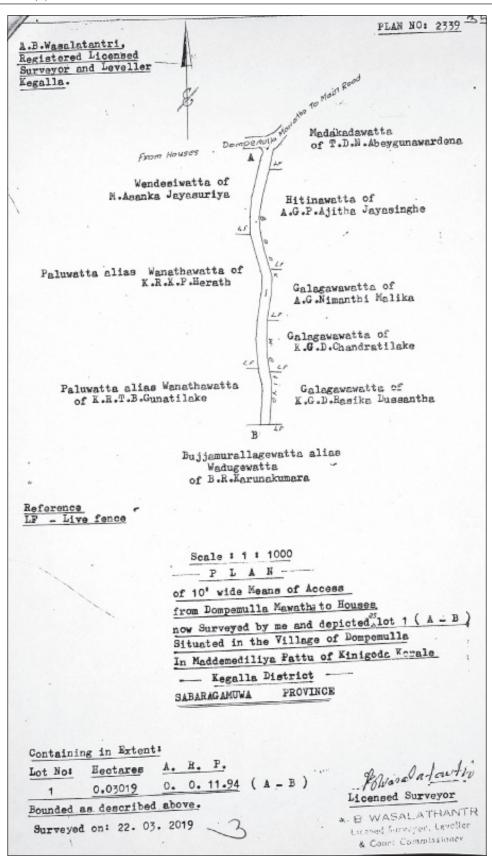
At the office of Rambukkana Pradeshiya Sabha, 30th April, 2020.

Road Description :

	Length 95.5 Meters	Width: - 3 Meters
Name of the Road	- Galagawawatte Road	
Division	- Daluggala, Pinnawala	
The Start	- Close to house of Asanka Jay	yasuriya, Road of Daluggala Dampemulla
The End	- Close to lands of B. R. Neel	Karunakumara

Galagawatta Road starting from the house of Mr. Asanka Jayasuriya bounded on the left by the land of Borellahena claimed by T. D. N. Abayagunawardana, Hitinawatta claimed by A. J. P. Ajith Jayasingha, Galagawawatta claimed by A. G. D. Nimanthi Malika Jayasingha, Galagawatta claimed by K. G. D. Chandrathilaka, Galagawawatta claimed by K. G. D. Rasika Dushyantha.

And, bounded on the South by the lands of Paluwatta claimed by M. Asanka Gayan Jayasuriya, Paluwatta claimed by K. R. K. B. Herath, Paluwatta *alias* Wanathwatta claimed by K. R. K. B. Herath.

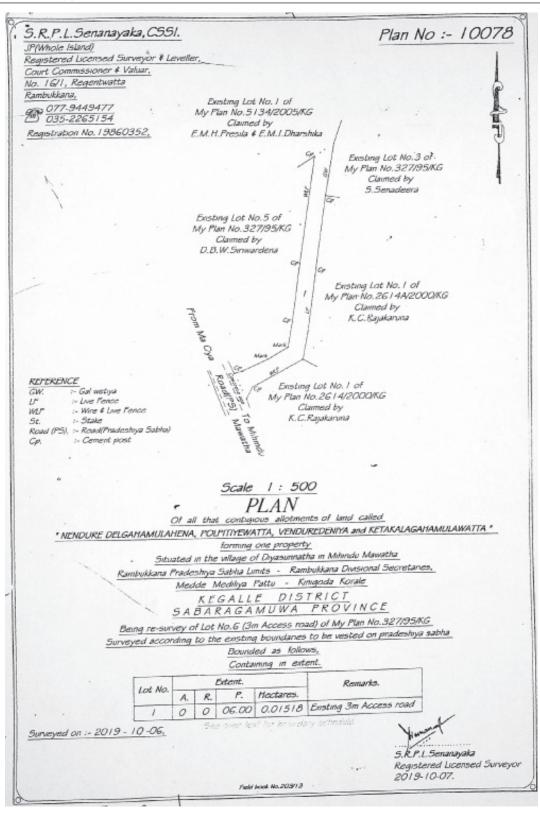


Land Description :

	Length 175 feet	Width: - 10 Feet
Name of the Road	- First Lane of Mang	uswatte
Division	- Eriyawa	
The Start	- Close to land of K.	C. Rajakaruna of Ma Oya, Mihindu Mawatha
The End	- Close to land of E. M	M. H. Prasheela

First Lane Manguswatte Road starting from the land of A. G. K. C. Rajakaruna of Ma oya, Mihindu Mawatha and bounded on the left by the land called Kongala, Ketakalagahamulawatta claimed by D. B. W. Siriwardana Sunil of Vedure Delgahamulahena, Polpitiyawatta, Veduredeniya and Ketakalagahamulawatta claimed by E. M. H. Prasheela and E. M. I. Darshaka.

And, bounded on the right by the lands called Vedure Delgahamulahema, Polpitiyawatta, Veduredeniya and Ketakalagahamulawatta claimed by A. C. K. G. Rajakaruna, Vedure Delgahamulahena, Polpitiyawatta, Veduredeniya and Ketakalagamulwatta claimed by K. R. G. L. S. Senadeera.



PRINTED AT THE DEPARTMENT OF GOVERNMENT PRINTING, SRI LANKA.