N.B.- (i) The List of Jurors in Galle - Balapitiya Jurisdiction Areas in year 2022 has been published in part VI of this *Gazette* in Sinhala, Tamil and English Languages.

(ii) Part II of the Gazette No. 2276 of 12.04.2022 was not published.



අංක 2,277 - 2022 අපේල් මස 22 වැනි සිකුරාදා - 2022.04.22 No. 2,277 - FRIDAY APRIL 22, 2022

(Published by Authority)

PART IV (A) – PROVINCIAL COUNCILS

(Separate paging is given to each language of every Part in order that it may be filed separately)

	PAGE		PAGE
Proclamations, &c., by the Governors	 —	Examinations, Results of Examinations, &c.	
Appointments, &c., by the Governors Other Appointments &c.	 _	Notices calling for Tenders	
Provincial Councils Notifications	 608	Sale of Articles, &c.	 _
By-Laws	 —	Sale of Toll and Other Rents	
Posts - Vacant	 	Miscellaneous Notices	 _

Note.— Jayamaga Development, Social Services and Charity Foundation (Incorporation) Bill was published as a supplement to the *Part II of the Gazette of the Democratic Socialist Republic of Sri Lanka* of 22nd April, 2022.

IMPORTANT NOTICE REGARDING ACCEPTANCE OF NOTICES FOR PUBLICATION IN THE WEEKLY "GAZETTE"

ATTENTION is drawn to the Notification appearing in the 1st week of every month, regarding the latest dates and times of acceptance of Notices for publication in the weekly *Gazettes*, at the end of every weekly *Gazette* of Democratic Socialist Republic of Sri Lanka.

All Notices to be published in the weekly *Gazettes* shall close at 12.00 noon of each Friday, two weeks before the date of publication. All Government Departments, Corporations, Boards, etc. are hereby advised that Notifications fixing closing dates and times of applications in respect of Post-Vacancies, Examinations, Tender Notices and dates and times of Auction Sales, etc. should be prepared by giving adequate time both from the date of despatch of notices to Govt. Press and from the date of publication, thereby enabling those interested in the contents of such notices to actively and positively participate please note that inquiries and complaints made in respect of corrections pertaining to notification will not be entertained after three months from the date of publication.

All notices to be published in the weekly *Gazettes* should reach Government Press two weeks before the date of publication *i.e.* notices for publication in the weekly *Gazette* of 13th May, 2022 should reach Government Press on or before 12.00 noon on 29th April, 2022. Electronic Transactions Act, No. 19 of 2006 - Section 9

"Where any Act or enactment provides that any Proclamation, rule, regulation, order, by-law, notification or other matter shall be published in the Gazette, then such requirement shall be deemed to have been satisfied if such rule, regulation, order, by-law, notification or other matter is published in an electronic form of the Gazette."

Department of Government Printing, Colombo 08, 01st January, 2022 This Gazette can be downloaded from www.documents.gov.lk



GANGANI LIYANAGE, Government Printer.

607 - B 82336- 5,403 (04/2022)

Provincial Councils Notifications

PRADESHIYA SABHA - KURUNEGALA

Declaration as a Developed Area

BY virtue of powers vested in the Assistant Commissioners of Local Government under the Sub-section (1) of Section 134 of the Pradeshiya Sabha Act No. 15 of 1987, I do hereby declared to the public that I have granted the approval for the following resolution which has been adopted under resolution No. 05 by the Pradeshiya Sabha Kurunegala at the general meeting held on 21st of November, 2019 by virtue of powers vested in the Pradeshiya Sabha under the aforesaid subsection.

M. T. N. KARUNASENA, Assistant Commissioner of Local Government. Kurunegala District.

04th April, 2022, At office of the Assistant Commissioner of Local Government, Kurunegala.

RESOLUTION

In terms of powers vested in the Kurunegala Pradeshiya Sabha by sub-section (1) of section 134 of the Pradeshiya Sabha Act No. 15 of 1987, the Kurunegala Pradeshiya Sabha proposes that the area located within the Kurunegala Pradeshiya Sabha described in the following map and schedule should be admitted as developed area since Kurunegala Pradeshiya Sabha has performed to extend its services at maximum level, and

Kurunegala Pradeshiya Sabha that action should be taken to obtain the approval of the Assistant Commissioner of Local Government of the Kurunegala Administrative District for the resolution passed on such admittance,

Geological Coordinates of the area proposed to be declared as a developed area in extent of 0.34 Square Kilometers and perimeter of 4.1 Kilometers situated in Hiripitiya Road 03 within the jurisdiction of Kurunegala Pradeshiya Sabha in Kurunegala District in the North Western Province and the register of names of the relevant owners of the Boundaries.

Serial No.	Latitudes	Longitudes	Details of Owners within limits
01	7.558546°	80.365960°	The boundary of the land belonging to Cooperative Rural Bank
02	7.558560°	80.365944°	The boundary of the land belonging to Mr. Thilakarathna
03	7.558829°	80.365826°	The boundary of the land belonging to Mr. Sampath
04	7.558892°	80.365787°	The boundary of the land belonging to Mr.Dissanayaka
05	7.559082°	80.365687°	The boundary of the land belonging to Mrs. K. Y. M. Rathnayaka
06	7.559174°	80.365601°	
07	7.559314°	80.365498°	The boundary of the land belonging to Mr. R. Suranga Peiris
08	7.559365°	80.365458°	

Description of Latitude and Longitude Hiripitiya Para 3

[]			
Serial No.	Latitudes	Longitudes	Details of Owners within limits
09	7.559865°	80.365179°	The boundary of the land belonging to Mr. I. P. S. Neththasinghe
10	7559959°	80.365156°	The boundary of the land belonging to Mrs. Leelawathy
11	7.560134°	80.365149°	The boundary of the land belonging to Mr.M. Kulathunga
12	7.560666°	80.365050°	The boundary of the land belonging to Mr. H.M. Hemapala
13	7.561128°	80.365001°	The boundary of the land belonging to Mr. Chaminda
14	7.561323°	80.364903°	The boundary of the land belonging to Mr. S. C. A. N. Gunasinghe
15	7.561404°	80.364808°	The boundary of the land belonging to Mr. M. K. Rathnayaka
16	7.561428°	80.364729°	The boundary of the land belonging to Mrs. P. P. Gunawathy
17	7.561469°	80.364668°	The boundary of the land belonging to Mr. P. U. Kumara
18	7.561494°	80.364592°	
19	7.561428°	80.364494°	
20	7.561393°	80.364418°	
21	7.561342°	80.364214°	
22	7.561393°	80.364171°	The boundary of the land belonging to Mr. I. B. Wickramasinghe
23	7.561506°	80.364109°	
24	7.561580°	80.364121°	
25	7.561599°	80.364144°	
26	7.561634°	80.364153°	
27	7.561684°	80.364154°	The boundary of the land belonging to Mrs. Soma Basnayaka
28	7.561971°	80.364079°	The boundary of the land belonging to Mrs. K. M. Malanika
29	7.562192°	80.363956°	
30	7.562291°	80.363881°	
31	7.562399°	80.363823°	
32	7.562421°	80.363821°	The boundary of the land belonging to Mr. Kumarasinghe
33	7.562465°	80.363886°	
34	7.562544°	80.363949°	
35	7.562592°	80.363944°	

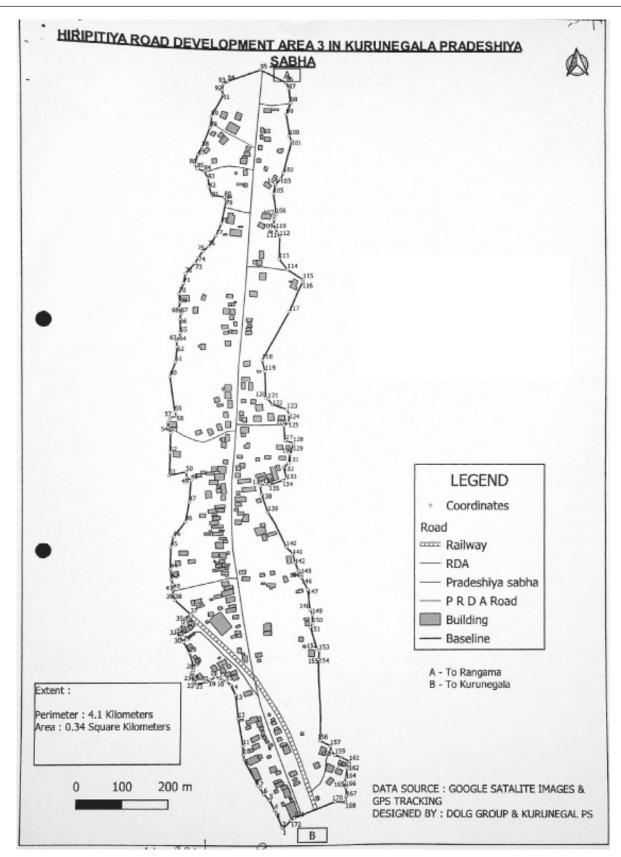
Serial No.	Latitudes	Longitudes	Details of Owners within limits
36	7.562668°	80.363980°	
37	7.562743°	80.364092°	
38	7.563031°	80.363783°	
39	7.563141°	80.363747°	
40	7.563237°	80.363747°	The boundary of the land belonging to Mrs. K. M. Malanika
41	7.563342°	80.363738°	The boundary of the fand befolging to wits. K. W. Mafalinka
42	7.563431°	80.363715°	
43	7.563648°	80.363692°	
44	7.564080°	80.363696°	
45	7.564283°	80.363751°	
46	7.564595°	80.363985°	The boundary of the land belonging to Mr. B. M. N. Basnayaka
47	7.564984°	80.364058°	The boundary of the land belonging to Mr. P. K. Basnayaka
48	7.565417°	80.364089°	The boundary of the land belonging to Mrs. W. M. C. M. J. Menike
49	7.565474°	80.364010°	The boundary of the land belonging to Mr. S. B. M. Karunarathna
50	7.565583°	80.363992°	The boundary of the land belonging to Mr. S. B. M. Premarathna
51	7.565520°	80.363662°	The boundary of the land belonging to Mr. S. B. M. Premarathna
52	7.565948°	80.363677°	
53	7.566371°	80.363686°	
54	7.566479°	80.363632°	
55	7.566571°	80.363630°	The boundary of the land belonging to Mr. E. Boyagoda
56	7.566626°	80.363666°	The boundary of the fand belonging to Mr. E. Boyagoda
57	7.566675°	80.363674°	
58	7.566698°	80.363801°	
59	7.566784°	80.363766°	
60	7.567501°	80.363663°	The boundary of the land belonging to Mr. T. H. L. Silva
61	7.567784°	80.363772°	The boundary of the land belonging to Mr. D. M. S. K. Basnayaka
62	7.568087°	80.363806°	
63	7.568202°	80.363793°	The boundary of the land belonging to Mr. Aberuwan
64	7.568294°	80.363850°	

Serial No.	Latitudes	Longitudes	Details of Owners within limits
65	7.568367°	80.363868°	
66	7.568641°	80.363853°	
67	7.568757°	80.363875°	The boundary of the land belonging to Mr. B. M. Ananda
68	7.568861°	80.363833°	
69	7.568984°	80.363856°	
70	7.569156°	80.363836°	The hour dame of the log d holes size to Mr. Hereth
71	7.569363°	80.363923°	The boundary of the land belonging to Mr. Herath
72	7.569557°	80.363957°	
73	7.569769°	80.364152°	
74	7.569890°	80.364217°	
75	7.570008°	80.364299°	
76	7.570105°	80.364412°	
77	7.570316°	80.364557°	
78	7.570575°	80.364670°	The boundary of the land belonging to Mrs. Mallika Aberuwan
79	7.571034°	80.364759°	
80	7.571110°	80.364728°	
81	7.571138°	80.364483°	
82	7.571313°	80.364423°	
83	7.571488°	80.364400°	
84	7.571619°	80.364323°	
85	7.571675°	80.364186°	
86	7.571746°	80.364132°	
87	7.571955°	80.364191°	The boundary of the land belonging to Mr. W. P. D. Wickramanayaka
88	7.572103°	80.364276°	
89	7.572509°	80.364435°	
90	7.572735°	80.364465°	The boundary of the land belonging to Mr. D. M. Rajapaksha
91	7.573162°	80.364693°	
92	7.573270°	80.364668°	
93	7.573394°	80.364701°	The boundary of the Rangama Catholic Cemetery
94	7.573449°	80.364787°	
95	7.573692°	80.365439°	The boundary of the land belonging to Mr. Sarath
96	7.573436°	80.365950°	The boundary of the Coconut land belonging to Land Development

Serial No.	Latitudes	Longitudes	Details of Owners within limits
97	7.573321°	80.366008°	
98	7.573013°	80.366037°	
99	7.572791°	80.365957°	
100	7.572355°	80.366013°	The boundary of the Public Land belonging to Kurunegala Pradeshiya Sabha
101	7.572246°	80.366062°	
102	7.571582°	80.365894°	
102	7.571479°	80.365848°	
103	7.571372°	80.365740°	The boundary of the land belonging to Mr. B. M. P. Basnayaka
101	7.571186°	80.365702°	
105	7.570772°	80.365748°	
107	7.570731°	80.365712°	The boundary of the land belonging to Mr. S. P. Wimalasena
108	7.570667°	80.365721°	
109	7.570566°	80.365703°	-
110	7.570467°	80.365755°	
111	7.570390°	80.365778°	The boundary of the land belonging to Mr. E. W. U. C. Wijerathna
112	7.570319°	80.365832°	
113	7.569864°	80.365822°	
114	7.569650°	80.365990°	
115	7.569459°	80.366302°	
116	7.569404°	80.366295°	
117	7.568810°	80.366030°	The boundary of the land belonging to Mr. C. P. Rangama
118	7.567078°	80.365570°	
119	7.567606°	80.365554°	
120	7.567075°	80.365571°	The boundary of the land belonging to Mr. B. N. Wijesena
121	7.567055°	80.365613°	The boundary of the land belonging to Mr. S. Hetti Arachchi
122	7.566941°	80.365699°	The boundary of the land belonging to Mr. Premarathna
123	7.566845°	80.365990°	
124	7.566738°	80.366036°	The boundary of the land belonging to Mr. Premarathna
125	7.566570°	80.366022°	
126	7.566525°	80.365931°	The boundary of the land belonging to Mr. Palitha
127	7.566208°	80.365955°	The boundary of the land belonging to Mrs. D. M. J. Yashoda

Serial			
No.	Latitudes	Longitudes	Details of Owners within limits
128	7.566172°	80.366113°	
129	7.566138°	80.366110°	The boundary of the land belonging to Mr. A. M. C. K Bandara
130	7.565946°	80.366053°	
131	7.565762°	80.366025°	The boundary of the Rangama Temple Land
132	7.565688°	80.365926°	
133	7.565459°	80.365984°	
134	7.565420°	80.365912°	
135	7.565335°	80.365640°	The boundary of the land belonging to Mr. S. B. M. N. Bandara
136	7.565346°	80.365570°	
137	7.565314°	80.365465°	
138	7.565132°	80.365494°	
139	7.564780°	80.365619°	The boundary of the land belonging to Mr. M. Jayakodi
140	7.564080°	80.365987°	
141	7.563955°	80.366113°	The boundary of the land belonging to Mr. S. M. D. Samarakoon
142	7.563770°	80.366161°	
143	7.563620°	80.366227	The boundary of the land belonging to Mr. R. M. Senarathna
144	7.563593°	80.366255°	
145	7.563531°	80.366286°	
146	7.563478°	80.366294°	
147	7.563227°	80.366417°	
148	7.562835°	80.366461°	
149	7.562729°	80.366509°	
150	7.562551°	80.366515°	
151	7.562475°	80.366473°	The boundary of the land belonging to Mr. K. P. N. Olagama
152	7.562040°	80.366607°	
153	7.562006°	80.366648°	
154	7.561848°	80.366647°	
155	7.561836°	80.366632°	
156	7.560234°	80.366676°	

Serial No.	Latitudes	Longitudes	Details of Owners within limits
157	7.560133°	80.366881°	The boundary of the land belonging to Mr. D. M. Dissanayaka
158	7.560025°	80.366899°	
159	7.559958°	80.366976°	
160	7.559909°	80.367104°	
161	7.559823°	80.367260°	The boundary of the land belonging to Mr. P. D. S. R. Wijesundara
162	7.559774°	80.367253°	
163	7.559696°	80.367217°	
164	7.559512°	80.367193°	The boundary of the land belonging to Mr. R. M. Rathnayaka
165	7.559420°	80.367160°	
166	7.559325°	80.367191°	
167	7.559166°	80.367204°	The head demonstration of the land halo and the Martin Market Martin demonstration demon
168	7.559082°	80.367177°	The boundary of the land belonging to Mr. H. M. A. M. Harischandra
169	7.559043°	80.367185°	
170	7.559052°	80.366978°	
171	7.558740°	80.366171°	The boundary of the land belonging to Mr. R. Thilakarathna
172	7.558699°	80.366110°	



IV (අ) කොටස - ශී ලංකා පුජාතාන්තික සමාජවාදී ජනරජයේ ගැසට් පතුය - 2022.04.22 Part IV (Α) – GAZETTE OF THE DEMOCRATIC SOCIALIST REPUBLIC OF SRI LANKA – 22.04.2022

04-381/1

PRADESHIYA SABHA - KURUNEGALA

Declaration as a Developed Area

BY virtue of powers vested in the Assistant Commissioners of Local Government under the Sub-section (1) of Section 134 of the Pradeshiya Sabha Act No. 15 of 1987, I do hereby declared to the public that I have granted the approval for the following resolution which has been adopted under resolution No. 05 by the Pradeshiya Sabha Kurunegala at the general meeting held on 21st of November, 2019 by virtue of powers vested in the Pradeshiya Sabha under the aforesaid subsection.

M. T. N. KARUNASENA, Assistant Commissioner of Local Government. Kurunegala District.

At office of the Assistant Commissioner of Local Government, Kurunegala, 04th April, 2022.

RESOLUTION

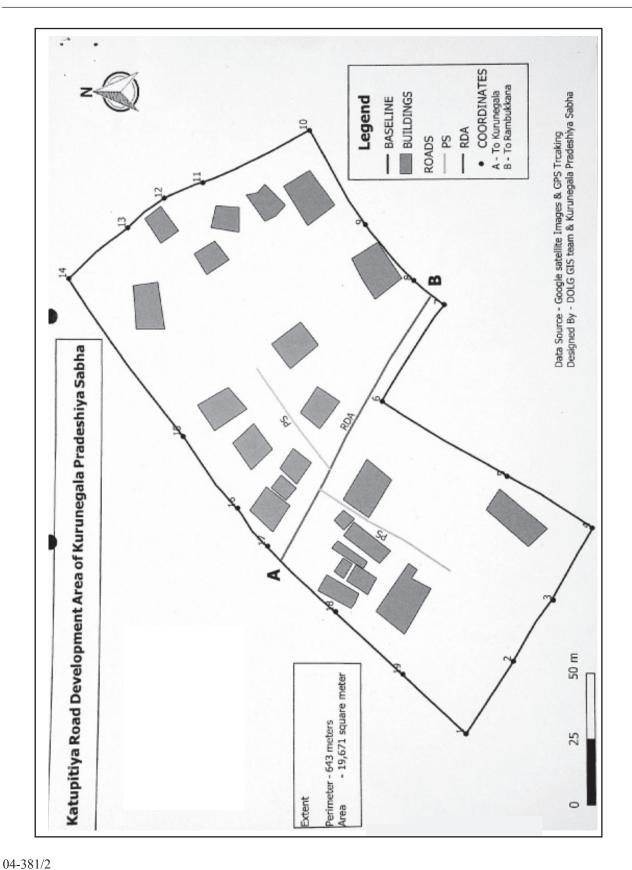
In terms of powers vested in the Kurunegala Pradeshiya Sabha by subsection (1) of section 134 of the Pradeshiya Sabha Act No. 15 of 1987, the Kurunegala Pradeshiya Sabha proposes that the area located within the Kurunegala Pradeshiya Sabha described in the following map and schedule should be admitted as developed area since Kurunegala Pradeshiya Sabha has performed to extend its services at maximum level, and

Kurunegala Pradeshiya Sabha that action should be taken to obtain the approval of the Assistant Commissioner of Local Government of the Kurunegala Administrative District for the resolution passed on such admittance,

Geological Coordinates of the area proposed to be declared as a developed area in extent of 19,671 Square Kilometers and perimeter of 643 Kilometers situated in Katupitiya Road within the jurisdiction of Kurunegala Pradeshiya Sabha in Kurunegala District in the North Western Province and the register of names of the relevant owners of the Boundaries.

Serial No. Latitudes Longitudes Details of Owners within limts 01 7.437029° 80.337838° The boundary of the land belonging to Mr. J. Nasardeen 02 7.436864° 80.338057° The boundary of the land belonging to Mrs. J. M. C. Damayanthi 7.436761° 80.338279° 03 04 7.436607° 80.338508° The boundary of the land belonging to Mr. M. J. Damgampola 05 7.436872° 80.338731° 06 7.437322° 80.338975° The boundary of the land belonging to Ceylon Electricity Board 07 7.437119° 80.339278° 08 7.437187° 80.339387° The boundary of the land belonging to Mr. Wipula Liyanage 09 7.437346° 80.339605° 10 7.437551° 80.339932° The boundary of the land belonging to Mr. Ajith Mayadunna 11 7.437845° 80.339819° 12 7.438084° 80.339734° The boundary of the land belonging to Mr. D. J. Abesekara 13 7.438203° 80.339603° The boundary of the land belonging to Mr. G. K. Gyanathilaka 14 7.438389° 80.339436° The boundary of the land belonging to Mr. J. M. A. Samaraweera 80.338907° 15 7.438012° The boundary of the land belonging to Mr. A. M. Weerasinghe 16 7.437842° 80.338687° The boundary of the land belonging to Mr. Kesharasinghe 17 7.437706° 80.338477° The boundary of the land belonging to Mr. Jayantha 18 7.437440° 80.338238° The boundary of the land belonging to Mrs. Reeta Chandani 19 7.437286° 80.338103°

Description of Latitude and Longitude Katupitiya Road



PRADESHIYA SABHA - KURUNEGALA

Declaration as a Developed Area

BY virtue of powers vested in the Assistant Commissioners of Local Government under the Sub-section (1) of Section 134 of the Pradeshiya Sabha Act No. 15 of 1987, I do hereby declared to the public that I have granted the approval for the following resolution which has been adopted under resolution No. 05 by the Pradeshiya Sabha Kurunegala at the general meeting held on 21st of November, 2019 by virtue of powers vested in the Pradeshiya Sabha under the aforesaid subsection.

M. T. N. KARUNASENA, Assistant Commissioner of Local Government. Kurunegala District.

At office of the Assistant Commissioner of Local Government, Kurunegala, 04th April, 2022.

RESOLUTION

In terms of powers vested in the Kurunegala Pradeshiya Sabha by subsection (1) of section 134 of the Pradeshiya Sabha Act No. 15 of 1987, the Kurunegala Pradeshiya Sabha proposes that the area located within the Kurunegala Pradeshiya Sabha described in the following map and schedule should be admitted as developed area since Kurunegala Pradeshiya Sabha has performed to extend its services at maximum level,

Kurunegala Pradeshiya Sabha that action should be taken to obtain the approval of the Assistant Commissioner of Local Government of the Kurunegala Administrative District for the resolution passed on such admittance,

Geological Coordinates of the area proposed to be declared as a developed area in extent of 0.64 Square Kilometers and perimeter of 6.12 Kilometers situated in Kandy Road within the jurisdiction of Kurunegala Pradeshiya Sabha in Kurunegala District in the North Western Province and the register of names of the relevant owners of the Boundaries.

Serial No.	Latitudes	Longitudes	Details of Owners within limits
01	7.478870°	80.382555°	The boundary of the land belonging to Mr. J. S. A. Jawas
02	7.478903°	80.382641°	The boundary of the land belonging to Mr. J. S. Ajwar
03	7.479046°	80.382675°	The boundary of the land belonging to Mr. A. R. Faleel
04	7.479065°	80.383071°	The boundary of the land belonging to Mrs. M. H. F. Arooshiya
05	7.479105°	80.383160°	The boundary of the land belonging to Mr. M. P. M. Farook
06	7.479234°	80.383951°	The boundary of the land belonging to Mr. Hussain Mohamed
07	7.479427°	80.384587°	The boundary of the land belonging to Mr. Mohammed Sali
08	7.479685°	80.385730°	The hours down of the low d heles size to May M. C. Citlather Assessed
09	7.479709°	80.385991°	The boundary of the land belonging to Mrs. M. S. Siththy Aseema
10	7.478078°	80.386752°	The boundary of the land belonging to Mrs. M. S.Siththy Rihana

Description of Latitude and Longitude Kandy Road

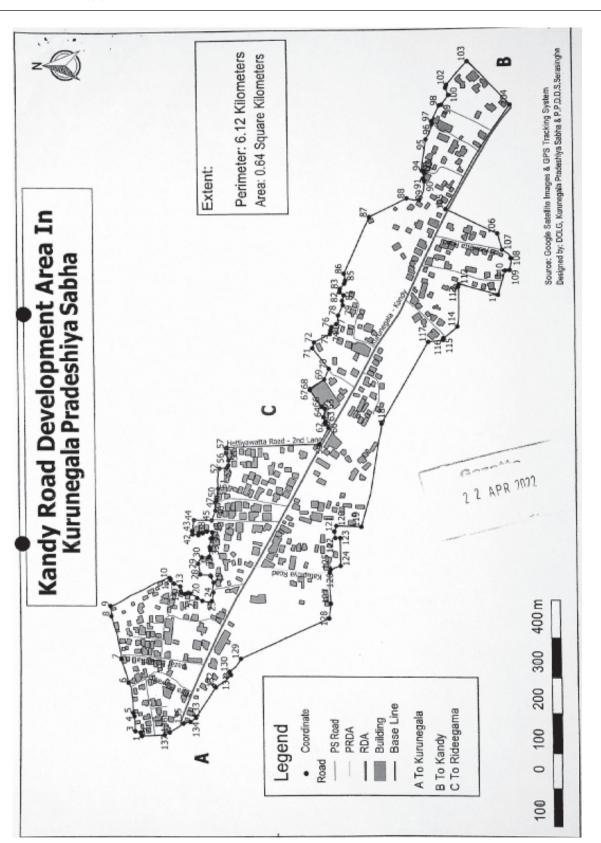
Serial No.	Latitudes	Longitudes	Details of Owners within limits
11	7.478058°	80.386733°	The boundary of the land belonging to Mr. M. S. M. Mawjood
12	7.478052°	80.386696°	The boundary of the land belonging to Mr. M. S. M. Hafeel
13	7.477960°	80.386594°	The boundary of the land belonging to Arabic College
14	7.477795°	80.386524°	The boundary of the land belonging to Mr. M. S. M. Mawjood
15	7.477779°	80.386389°	The boundary of the land belonging to Mr. M. S. M. Feroos
16	7.477764°	80.386352°	The boundary of the land belonging to Mr. M. M. Sajda Farwin
17	7.477671°	80.386324°	The boundary of the land belonging to Mr. Riskhan
18	7.477639°	80.386326°	The boundary of the land belonging to Mr.M. M. Sajda Farwin
19	7.477573°	80.386352°	The boundary of the land belonging to Mr.M. S. M. Hasheel
20	7.477509°	80.386333°	The boundary of the land belonging to Mr. M. N. M. Fayis
21	7.477330°	80.386211°	The boundary of the land belonging to Mr. M. H. M. Nazahir
22	7.477187°	80.386135°	The boundary of the land belonging to Mr. M. I. M. Safras
23	7.476925°	80.386133°	The boundary of the land belonging to Mr. M. S. M. Hasheel
24	7.476881°	80.386373°	The boundary of the land belonging to Mr. M. J. M. Iyabdeeen
25	7.476875°	80.386618°	The boundary of the land belonging to Mr. M. J. M. Wahabdeen
26	7.476939°	80.386797°	Public Land
27	7.476958°	80.386815°	The boundary of the land belonging to Mr. M. C. A. Rasab
28	7.477238°	80.386846°	The boundary of the land where the Oil Mill is located belonging to Mr. Mohammadiya
29	7.477294°	80.387122°	The boundary of the land belonging to Mr. N. M. A. Aees
30	7.477182°	80.387305°	The boundary of the land belonging to Mr. K. A. L. Weerakoon
31	7.477006°	80.387300°	
32	7.476979°	80.387326°	The boundary of the land belonging to Mr. M. C. A. Rasab
33	7.476962°	80.387488°	The boundary of the land belonging to Mr. K. A. L. Weerakoon
34	7.476973°	80.387573°	The boundary of the land belonging to Mr. Kebdeen
35	7A76939°	80.387806°	
36	7.476904°	80.387820°	The boundary of the land belonging to Mr. A. Darmasena
37	7.476896°	80.387969°	

Serial No.	Latitudes	Longitudes	Details of Owners within limits
38	7.477042°	80.387991°	
39	7.477166°	80.387945°	The boundary of the land belonging to Mr. S. H. Saheem
40	7.477260°	80.387954°	
41	7.477280°	80.387892°	The boundary of the land belonging to Mr. A. Sellamuththu
42	7.477440°	80.387912°	The boundary of the land belonging to Mr. Weerakoon
43	7.477449°	80.388005°	The boundary of the land belonging to Mr. Weerakoon
44	7.477399°	80.388299°	The boundary of the land belonging to Mr. Rishmi
45	7.476910°	80.388289°	The boundary of the land belonging to Mr. M. B. S. Bandaranayaka
46	7.476802°	80.388546°	The boundary of the land belonging to Mr. H. M. G. Herath
47	7.476808°	80.388770°	The boundary of the land belonging to Mr. H. L. M. F. Rahmathullah
48	7.476776°	80.388796°	The boundary of the land belonging to Mr. M. H. M Mubarak
49	7.476778°	80.388873°	The boundary of the land belonging to Mr. Upali Kulasena
50	7.476744°	80.388913°	The boundary of the land belonging to Mr. S. Sutha
51	7.476720°	80.389142°	The boundary of the land belonging to Mrs. N. K. Waruni
52	7.476680°	80.389679°	The boundary of the land belonging to Mr. A. R. M. Hassan
53	7.476469°	80.389703°	
54	7.476429°	80.389763°	The boundary of the land belonging to Mr. J. M. Naseer
55	7.476425°	80.389898°	The boundary of the land belonging to Mr. Gaja Mohideen
56	7.476499°	80.390089°	The boundary of the land belonging to Mr. M. M. M. Sulfi
57	7.476500°	80.390211°	The base dame of the band had an include to Mar C. Could an
58	7.476469°	80.390242°	The boundary of the land belonging to Mr. S. Sulthan
59	7.473934°	80.390333°	The boundary of the land belonging to Mr. L. E. C. Mohideen
60	7.473679°	80.390769°	The boundary of the land belonging to Hemas Private Limited
61	7.473763°	80.390865°	The boundary of the land belonging to Mr. J. M. T. V. Peiris
62	7.473774°	80.390916°	The hours down of the lend half we have to Ma Male 10.4.6
63	7.473754°	80.390941°	The boundary of the land belonging to Mr. Mohammed Sathafu
64	7.473812°	80.391047°	The boundary of the land belonging to Mr. C. S. Christian Fernando
65	7.473769°	80.391272°	The boundary of the land belonging to Mrs. V. M. D. Nayana Kumari

Serial No.	Latitudes	Longitudes	Details of Owners within limits
66	7.473861°	80.391328°	The boundary of the land belonging to Mr. K. M. R. Weerasinghe
67	7.474176°	80.391777°	The boundary of the land belonging to Mr. W. A. Dayanandha
68	7.474166°	80.391808°	The boundary of the land belonging to Mr. M. S. M. Nawshad
69	7.473782°	80.392056°	
70	7.473655°	80.392345°	The boundary of the land belonging to Mrs. T. Jemeela Umma
71	7.474090°	80.392892°	
72	7.474047°	80.393050°	
73	7.473610°	80.393272°	The boundary of the land belonging to Mr. M. R. M. Haris
74	7.473586°	80.393332°	
75	7.473592°	80.393365°	
76	7.473566°	80.393463°	The boundary of the land belonging to Mr. R. S. Perera
77	7.473432°	80.393543°	
78	7.473382°	80.393776°	
79	7.473286°	80.394025°	— The boundary of the land belonging to Mrs. Tikiri Menika
80	7.473304°	80.394157°	
81	7.473258°	80.394307°	The boundary of the land belonging to Mrs. S. H. M. Haneefa
82	7.473380°	80.394384°	The boundary of the land belonging to Mr. Aberathna
83	7.473368°	80.394477°	The hear demonstrated by the Meridian de Meridian de
84	7.473239°	80.394619°	The boundary of the land belonging to Mr. W. Miycal
85	7.473214°	80.394695°	The boundary of the land belonging to Mr. M. S. M. Nawshad
86	7.473249°	80.394882°	The boundary of the land belonging to Mr. W. Mycal
87	7.472515°	80.396404°	The boundary of the land belonging to Mr.Liyopol
88	7.471452°	80.396888°	The boundary of the land belonging to Mrs. Mallika Liyana Pathirana
89	7.471103°	80.396835°	The boundary of the land belonging to Mr. L. K. D. Jayatissa
90	7.470953°	80.397328°	The boundary of the land belonging to Mr. W. N. G. Perera
91	7.470996°	80.397410°	The boundary of the land belonging to Mr. Mohammed Baheer
92	7.470953°	80.397553°	The boundary of the land belonging to Mr. Mohamed
93	7.470969°	80.397606°	The houndary of the land holonging to Mr. S. W. Abssinghs
94	7.471022°	80.397631°	The boundary of the land belonging to Mr. S. W. Abesinghe

Serial No.	Latitudes	Longitudes	Details of Owners within limits
95	7.470906°	80.398454°	The boundary of the land belonging to Mr. S. Widyasekara
96	7.470737°	80.398854°	The boundary of the land belonging to Mr. W. Mycal
97	7.470750°	80.398935°	The boundary of the land belonging to Mr. R. N. Mahindha Rathnayaka
98	7.470534°	80.399354°	
99	7.470465°	80.399373°	The boundary of the land belonging to Mr. Dayani Kalansooriya
100	7.470281°	80.399632°	
101	7.470357°	80.399821°	The hour dame of the log d below size to Mr. M. Jacobson dame
102	7.470329°	80.399903°	The boundary of the land belonging to Mr. M. Jayasundara
103	7.469773°	80.400511°	
104	7.468661°	80.399337°	The boundary of the land belonging to Mr. U. S. Bandara
105	7.470387°	80.396585°	
106	7.469030°	80.395918°	The boundary of the land belonging to Mr. Kumarage Aththanayaka
107	7.468909°	80.395487°	The boundary of the land belonging to Mr. E. A. P. Aberathna
108	7.468686°	80.395264°	The boundary of the land belonging to Mrs. Katrina Harmy
109	7.468726°	80.394946°	The boundary of the land belonging to Mr. Rodrigo
110	7.468838°	80.394937°	The boundary of the land belonging to Mr.Sarath Ramya Kumara
111	7.469029°	80.394296°	The boundary of the land belonging to Mr. Sarath De Silva
112	7.470051°	80.394594°	The boundary of the land belonging to Mr. G. S. Weerakoon
113	7.470076°	80.394519°	The boundary of the land belonging to Mr. P. R. Pinnapola
114	7.470072°	80.393630°	The boundary of the land belonging to Mr. Dharma Wijaya School
115	7.470517°	80.393157°	The boundary of the land belonging to Mr. Sunil Perera
116	7.470527°	80.393108°	The boundary of the land belonging to Mr. Dharma Wijaya School
117	7.470929°	80.393061°	The boundary of the land belonging to Mr. W. A. T. R. Hemakumara
118	7.472223°	80.390887°	The boundary of the land belonging to Mr. W. M. Wathupala
119	7.472805°	80.388129°	The boundary of the land belonging to Mr. M. Nisham Abdeen
120	7.473494°	80.388155°	The boundary of the land belonging to Mr. Sunil Roopasinghe
121	7.473546°	80.388005°	
122	7.473527°	80.387827°	The boundary of the land belonging to Mrs. Sithra Kumari

Serial No.	Latitudes	Longitudes	Details of Owners within limits
123	7.473386°	80.387832°	The boundary of the land belonging to Mrs. M. Munawwara
124	7.473383°	80.387086°	The boundary of the land belonging to Mr. Mohammed Asmi
125	7.473651°	80.386989°	The boundary of the land belonging to Mr. A.M. A. Samad
126	7.473686°	80.386896°	The boundary of the land belonging to Mr. Haleel Rahman
127	7.473666°	80.386092°	The boundary of the land belonging to Mr. Sadik
128	7.473712°	80.385681°	The boundary of the land belonging to Mr. W. M. S. Wijesinghe
129	7.476145°	80.384599°	The boundary of the land belonging to Mr.Abdullah
130	7.476461°	80.384253°	The boundary of the land belonging to Mr. N. J. Anver
131	7.476419°	80.384166°	The boundary of the fand befonging to fvir. IV. J. Aliver
132	7.476843°	80.383835°	The boundary of the land belonging to Mr. Najeem
133	7.477390°	80.383045°	The boundary of the land belonging to Mrs. J. Sameetha
134	7.477545°	80.382931°	The boundary of the land belonging to Mr. T.Mohammed Irfan
135	7.477726°	80.382889°	The boundary of the land belonging to Mr. N. M. N. Nawfar
136	7.478117°	80.382637°	The boundary of the land belonging to Mr. I. S. Jawalas
137	7.478248°	80.382583°	The boundary of the land belonging to Mr. A. J. M. Asmal



PRADESHIYA SABHA - KURUNEGALA

Declaration as a Developed Area

BY virtue of powers vested in the Assistant Commissioners of Local Government under the Sub-section (1) of Section 134 of the Pradeshiya Sabha Act, No. 15 of 1987, I do hereby declared to the public that I have granted the approval for the following resolution which has been adopted under resolution No. 05 by the Pradeshiya Sabha Kurunegala at the general meeting held on 21st of November, 2019 by virtue of powers vested in the Pradeshiya Sabha under the aforesaid sub-section.

M. T. N. KARUNASENA, Assistant Commissioner of Local Government. Kurunegala District.

04th April, 2022, At office of the Assistant Commissioner of Local Government, Kurunegala.

RESOLUTION

In terms of powers vested in the Kurunegala Pradeshiya Sabha by sub-section (1) of section 134 of the Pradeshiya Sabha Act ,No. 15 of 1987, the Kurunegala Pradeshiya Sabha proposes that the area located within the Kurunegala Pradeshiya Sabha described in the following map and schedule should be admitted as developed area since Kurunegala Pradeshiya Sabha has performed to extend its services at maximum level, and

Kurunegala Pradeshiya Sabha that action should be taken to obtain the approval of the Assistant Commissioner of Local Government of the Kurunegala Administrative District for the resolution passed on such admittance,

Geological Coordinates of the area proposed to be declared as a developed area in extent of 0.57 Square Kilometers and perimeter of 6.86 Kilometers situated in Dambulla Road within the jurisdiction of Kurunegala Pradeshiya Sabha in Kurunegala District in the North Western Province and the register of names of the relevant owners of the Boundaries.

Description of Latitude and Longitude Dambulla Road

Serial No.	Latitudes	Longitudes	Details of Owners within limits
01	7.508025°	80.403807°	
02	7.508030°	80.403763°	The boundary of the land belonging to Rosy Enterprises
03	7.508058°	80.403754°	
04	7.508123°	80.403823°	
05	7.508214°	80.403899°	The houndary of the land helenging to WAS Institution
06	7.508216°	80.403940°	The boundary of the land belonging to WAS Institution
07	7.508273°	80.404074°	
08	7.508247°	80.404175°	
09	7.508218°	80.404465°	By Road to farm land

Serial No.	Latitudes	Longitudes	Details of Owners within limits
10	7.508063°	80.404554°	
11	7.508030°	80.404589°	The boundary of the land belonging to Mr. M. R. M. Ashar
12	7.508007°	80.404629°	
13	7.508053°	80.404712°	By Road to farm land
14	7.508060°	80.404753°	
15	7.508121°	80.404870°	The houndary of the land helenging to Mr. WAS Institution
16	7.508141°	80.404923°	The boundary of the land belonging to Mr. WAS Institution
17	7.508196°	80.404993°	
18	7.508346°	80.405095°	
19	7.508418°	80.405077°	
20	7.508519°	80:405108°	
21	7.508537°	80.405144°	
22	7.508565°	80.405165°	
23	7.508595°	80.405202°	The hear dame of the level had below in the Mar C. H. M. Direct
24	7.508647°	80.405337°	The boundary of the land belonging to Mr. S. H. M. Risvi
25	7.508720°	80.405431°	
26	7.508709°	80.405486°	
27	7.508635°	80.405578°	
28	7.508631°	80.405597°	
29	7.508637°	80.405612°	
30	7.508648°	80.405632°	The hourdary of the land heley size to Mr. Deskil
31	7.508715°	80.405707°	The boundary of the land belonging to Mr. Rashik
32	7.508844°	80.405775°	The boundary of the land belonging to Mrs. E. W. Siththy Madhriya
33	7.509141°	80.405977°	The boundary of the land belonging to Mr. M. R. M. Usair
34	7.509224°	80.405937°	
35	7.509241°	80.405971°	The houndary of the land belonging to Mr. Someon Usi
36	7.509226°	80.405991°	The boundary of the land belonging to Mr. Samoon Haji
37	7.509199°	80.405999°	
38	7.509199°	80.406017°	
39	7.509238°	80.406113°	The houndary of the land belonging to Mr. M. D. M. Userin
40	7.509233°	80.406228°	The boundary of the land belonging to Mr. M. R. M. Usair
41	7.509352°	80.406415°	

Serial No.	Latitudes	Longitudes	Details of Owners within limits
42	7.509415°	80.406454°	The boundary of the land belonging to Mr. A. S. Samsudeen
43	7.509450°	80.406519°	
44	7.509447°	80.406539°	The hour dame of the low divelop size to May Siththe Neckerson
45	7.509592°	80.406822°	The boundary of the land belonging to Mrs. Siththy Nasheeya
46	7.509584°	80.406881°	
47	7.509600°	80.406938°	
48	7.509618°	80.406961°	The boundary of the land belonging to Mr.S. A. M. Jalaldeen
49	7.509659°	80.407072°	
50	7.509657°	80.407135°	The boundary of the land belonging to Mr. S. A. M. Jalaldeen
51	7.509681°	80.407192°	
52	7.510205°	80.407249°	
53	7.510244°	80.407353°	The boundary of the land belonging to Mr. Imran
54	7.510260°	80.407360°	
55	7.510292°	80.407433°	
56	7.510290°	80.407447°	
57	7.510240°	80.407481°	
58	7.510080°	80.407994°	The boundary of the land belonging to Mr. R. M. Siwly
59	7.510073°	80.407996°	
60	7.510061°	80.407963°	
61	7.510046°	80.407948°	The boundary of the land belonging to Mrs. Aseemika
62	7.510034°	80.407990°	
63	7.510032°	80.408018°	
64	7.510050°	80.408060°	The boundary of the land belonging to Mrs. M. H. M. Aseem
65	7.510071°	80.408067°	
66	7.510147°	80.408137°	
67	7.510165°	80.408139°	The boundary of the land belonging to Mr. M. S. M Assar
68	7.510184°	80.408155°	
69	7.510253°	80.408176°	
70	7.510270°	80.408198°	
71	7.510261°	80.408212°	The boundary of the land belonging to Mr. A. K.S. Dulkarnine
72	7.510233°	80.408223°	

Serial No.	Latitudes	Longitudes	Details of Owners within limits
73	7.510234°	80.408241°	The hour dame of the lond helper size to Mrs. M. S. M. Deshare
74	7.510222°	80.408246°	The boundary of the land belonging to Mrs. M. S. M. Roshana
75	7.510213°	80.408279°	By Road
76	7.510213°	80.408295°	The boundary of the land belonging to Mr. M. H. M. Sulfikar
77	7.510218°	80.408305°	
78	7.510191°	80.408341°	
79	7.510219°	80.408335°	Forest Land
80	7.510279°	80.408404°	
81	7.510356°	80.408458°	
82	7.510371°	80.408486°	
83	7.510382°	80.408520°	
84	7.510592°	80.408461°	
85	7.510690°	80.408409°	
86	7.510859°	80.408388°	The head dame of the head halo are the Mars Consider Without a since the
87	7.510893°	80.408502°	The boundary of the land belonging to Mrs. Sunethra Wickramasinghe
88	7.510833°	80.408536°	
89	7.510687°	80.408586°	
90	7.510743°	80.408828°	
91	7.510760°	80.408991°	
92	7.510628°	80.409208°	The boundary of the land belonging to Mr. H. P. Lalith Abeysinghe
93	7.510705°	80.409348°	
94	7.510786°	80.409448°	
95	7.510844°	80.409595°	Forest Land
96	7.510894°	80.409633°	
97	7.511396°	80.409801°	
98	7.511497°	80.409845°	
99	7.511548°	80.409931°	
100	7.511599°	80.409970°	The boundary of the land belonging to Mr. Martin Silva
101	7.511617°	80.410021°	
102	7.511610°	80.410041°	
103	7.511608°	80.410080°	

Serial No.	Latitudes	Longitudes	Details of Owners within limits
104	7.511581°	80.410091°	
105	7.511608°	80.410191°	
106	7.511625°	80.410218°	The boundary of the land belonging to Mr. Lanka
107	7.511540°	80.410359°	
108	7.511463°	80.410412°	The boundary of the land belonging to Mr. H. P. Lalith Abesinghe
109	7.511418°	80.410486°	The boundary of the fand belonging to MI. H. P. Lanth Abesinghe
110	7.511412°	80.410662°	
111	7.511596°	80.410648°	
112	7.511587°	80.410664°	
113	7.511619°	80.410760°	The boundary of the land belonging to Mr. Pujith
114	7.511618°	80.410779°	
115	7.511571°	80.410957°	
116	7.511572°	80.411149°	
117	7.511648°	80.411116°	Canal
118	7.511730°	80.411117°	
119	7.511757°	80.411150°	
120	7.511759°	80.411240°	Ground
121	7.511808°	80.411405°	
122	7.511819°	80.411457°	
123	7.511872°	80.411506°	
124	7.511890°	80.411632°	Galle Manna Road
125	7.511888°	80.411694°	
126	7.511916°	80.411708°	The boundary of the land belonging to Mr. M. M. Gunasekara
127	7.511942°	80.411774°	
128	7.511947°	80.411854°	
129	7.511920°	80.411894°	The boundary of the land belonging to Mr. Shantha
130	7.511939°	80.411979°	
131	7.511971°	80.411990°	
132	7.512069°	80.412068°	
133	7.512097°	80.412072°	The boundary of the land belonging to Mr. M. M. Mansoor
134	7.512110°	80.412084°	
135	7.512149°	80.412230°	

Serial No.	Latitudes	Longitudes	Details of Owners within limits
136	7.512154°	80.412269°	
137	7.512136°	80.412292°	
138	7.512173°	80.412397°	Forest Land
139	7.512200°	80.412492°	
140	7.512200°	80.412508°	
141	7.511994°	80.412641°	
142	7.511991°	80.412690°	The boundary of the land belonging to Mr. Rifkahn
143	7.511990°	80.412784°	
144	7.512006°	80.412829°	
145	7.512031°	80.412947°	The boundary of the land belonging to Mr. D. H. I. Mahinda Silva
146	7.512033°	80.413061°	
147	7.512200°	80.413304°	
148	7.512675°	80.413118°	The boundary of the land belonging to Mr. Muthumala
149	7.512772°	80.413375°	Narampola Road
150	7.512664°	80.414157°	The boundary of the land belonging to Mr. Indika Rajakaruna
151	7.512679°	80.414285°	
152	7.512679°	80.414361°	
153	7.512712°	80.414398°	
154	7.512790°	80.414532°	
155	7.512830°	80.414556°	
156	7.512847°	80.414583°	The boundary of the land belonging to Mr. M. N. Siriwardana
157	7.512862°	80.414760°	
158	7.512943°	80.414951°	
159	7.513058°	80.415095°	
160	7.513126°	80.415124°	The boundary of the land belonging to Mrs. S. Sooriyan
161	7.513145°	80.415145°	The boundary of the land belonging to Mr. J. M. Riswan
162	7.513154°	80.415296°	By Road
163	7.513191°	80.415356°	The houndary of the land heles size to Mr. O. I. M. M. Stress
164	7.513125°	80.415614°	The boundary of the land belonging to Mr. O. I. M. Yoosup

Serial No.	Latitudes	Longitudes	Details of Owners within limits
165	7.513094°	80.415748°	
166	7.513419°	80.416034°	The boundary of the land belonging to Mr. S. A. Wijesekara
167	7.513560°	80.416246°	
168	7.513805°	80.416514°	
169	7.513980°	80.416523°	
170	7.514055°	80.416575°	
171	7.514065°	80.416640°	Ahithekka Pura Auction Land
172	7.514023°	80.416670°	
173	7.514025°	80.416724°	
174	7.514086°	80.416777°	The boundary of the land belonging to Mr. Chandrika Siriwardana
175	7.514037°	80.416818°	
176	7.514155°	80.416868°	The boundary of the land belonging to Mr. Siripala Aluthwatta
177	7.514119°	80.416973°	
178	7.514347°	80.416975°	The boundary of the land belonging to Mr. P. Ariyapala
179	7.514400°	80.417084°	The boundary of the land belonging to Mr. J. P. W. Jayaweera
180	7.514521°	80.417158°	
181	.7514611°	80.417263°	The boundary of the land belonging to Mrs. C. A.H. M. Gihani Chandra Kumari
182	7.514883°	80.417365°	
183	7.515249°	80.418674°	The hours down of the land below in a to Mr. H. L. Joneles Deiith
184	7.515275°	80.418795°	The boundary of the land belonging to Mr. H. J. Janaka Rajith
185	7.515301°	80.418903°	The hours down of the land below size to Mr. A. T. Sizione
186	7.515375°	80.418973°	The boundary of the land belonging to Mr. A. T. Sirisena
187	7.515462°	80.419184°	Dhammadawatta Road
188	7.515627°	80.419150°	
189	7.515695°	80.419305°]
190	7.515797°	80.419658°	
191	7.515608°	80.419786°	Dhammadawatta Road 2nd Land
192	7.515568°	80.419877°	
193	7.515473°	80.419996°	
194	7.515558°	80.420504°	The houndary of the land heles size to Mr. Sweeth Dense
195	7.515618°	80.420531°	The boundary of the land belonging to Mr. Sugath Perera

Serial No.	Latitudes	Longitudes	Details of Owners within limits
196	7.515599°	80.420641°	
197	7.515662°	80.420644°	
198	7.515929°	80.420513°	The boundary of the land belonging to Mr. Ajith Kumara Muhandram
199	7.516096°	80.420517°	
200	7.516135°	80.420598°	
201	7.515993°	80.420835°	Sallena Watta
202	7.515984°	80.420914°	The boundary of the land belonging to Mr. T. A. Seelawathy
203	7.515932°	80.420999°	
204	7.516153°	80.421470°	
205	7.516194°	80.421523°	The boundary of the land belonging to Mr. United Welfare Society
206	7.516492°	80.421520°	
207	7.516549°	80.421708°	The hear dame of the lead halo mains to Mr. K. K. C. Willie in the
208	7.516581°	80.421761°	The boundary of the land belonging to Mr. K. K. C. Wijesinghe
209	7.516777°	80.421745°	
210	7.516940°	80.422164°	The boundary of the land belonging to Central Points Auction Land
211	7.517091°	80.422099°	
212	7.517231°	80.422530°	The hourdene of the lord helen size to Mr. K. M. V. D. Kerimene and
213	7.517349°	80.422493°	The boundary of the land belonging to Mr. K. M. Y. B. Kariyapperuma
214	7.517651°	80.422935°	Idangapola Road
215	7.517777°	80.422943°	By Road
216	7.518239°	80.423386°	The boundary of the land belonging to Mr. L. H. Dammika Thushara
217	7.518306°	80.423488°	
218	7.518681°	80.423712°	The boundary of the land belonging to Highway Parts
219	7.518905°	80.424280°	The boundary of the land belonging to Mr. Senara Weerarathna
220	7.519207°	80.424503°	Lechchami Watta Road
221	7.519395°	80.424570°	The boundary of the land belonging to Mr. L. B. V. R. Karunarathna
222	7.520018°	80.425095°	
223	7 .520150°	80.425387°	The boundary of the land belonging to Mr. Matha Institution
224	7.520138°	80.425424°	The boundary of the rand belonging to Mr. Matha Institution
225	7.520110°	80.425460°	
226	7.520109°	80.425656°	Lashahami Watta hu Daad
227	7.520015°	80.425748°	Lechchami Watta by Road

Serial No.	Latitudes	Longitudes	Details of Owners within limits
228	7.520056°	80.425810°	The boundary of the land belonging to Mr. S.A. D. R. Wayalat
229	7.520154°	80.425827°	The boundary of the fand belonging to Mi. S.A. D. K. wayafat
230	7.520229°	80.425914°	The boundary of the land belonging to Mr. Wickramasooriya
231	7.520407°	80.426111°	
232	7.520530°	80.426366°	- Pradeshiya Sabha Road
233	7.520856°	80.426277°	Fradesinya Sabha Koau
234	7.520926°	80.426428°	The houndary of the land belonging to Mrs. W. Anulowsthi
235	7.520930°	80.426528°	The boundary of the land belonging to Mrs. W. Anulawathi
236	7.521084°	80.426695°	The boundary of the land belonging to Mr. S. B. Nalani
237	7.521128°	80.426908°	The boundary of the land belonging to MI. S. B. Narahi
238	7.521315°	80.427211°	The houndary of the land belonging to Mrs. Chandrowethy Wielromoginghe
239	7.521394°	80.427229°	The boundary of the land belonging to Mrs. Chandrawathy Wickramasinghe
240	7.521449°	80.427316°	The hand down of the local half on the Mr. Chine
241	7.521566°	80.427400°	The boundary of the land belonging to Mr. Chin
242	7.521617°	80.427583°	Forest Land
243	7.521600°	80.427882°	
244	7.520575°	80.428199°	Deduru Oya
245	7.520236°	80.428212°	The boundary of the land belonging to Water Board
246	7.520027°	80.428097°	The boundary of the land belonging to Mr. T. M. Kirimudiyanse
247	7.519657°	80.427512°	The boundary of the land belonging to Mr. K. Chandradasa
248	7.519772°	80.427177°	The boundary of the land belonging to Mr. A. H. M Salam
249	7.519702°	80.426924°	The boundary of the land belonging to Mr. J. C. Ashoka Subasinghe
250	7.518825°	80.427420°	
251	7.518700°	80.427290°	The base dama of the law the law in the Denne
252	7.518.053°	80.427867°	The boundary of the land belonging to Damro
253	7.516661°	80.426350°	
254	7.516685°	80.426227°	The boundary of the land belonging to Mr. Roshita Garden
255	7.517288°	80.425653°	The hours down of the land half a size to Mr. Index J. (1)
256	7.516601°	80.424594°	The boundary of the land belonging to Mr. Indra Jayanthi
257	7.516015°	80.423964°	The boundary of the land belonging to Mr. W. M. S. Wijesooriya
258	7.516053°	80.423747°	The boundary of the land belonging to Mrs. Sunethra Dayas Hathurusimghe

Serial No.	Latitudes	Longitudes	Details of Owners within limits
259	7.515687°	80.423329°	The boundary of the land belonging to Mrs. Pushpa Airangani
260	7.515358°	80.422536°	The hourdow of the land heles size to Mr. H. C. Asiyonthus
261	7.514938°	80.421759°	The boundary of the land belonging to Mr. H. G. Ariyarathna
262	7.514773°	80.421249°	The boundary of the land belonging to Mr. H. G. Gunathilaka
263	7.514361°	80.421381°	The boundary of the land belonging to Mr. Priyantha Chandrasiri
264	7.514106°	80.42 1186°	The boundary of the land belonging to Mr. Thilaksiri Kularathna
265	7.51395°	80.420943°	The boundary of the land belonging to Mr. S. Kotagoda Hetti
266	7.514009°	80.420867°	The boundary of the land belonging to Mr. A. M. P. Anura Piyatissa
267	7.514150°	80.420537°	
268	7.513810°	80.420039°	
269	7.513842°	80.419948°	Amalon Watta Road
270	7.513477°	80.419686°	
271	7.513447°	80.419545°	
272	7.513337°	80.419474°	The boundary of the land belonging to Mr.H. G.V. S. Wiatharana
273	7.513298°	80.419155°	
274	7.513021°	80.418637°	The boundary of the land belonging to Mr. W. E. A. Jayamanna
275	7.512947°	80.418671°	
276	7.512731°	80.418229°	The boundary of the land belonging to LSP Garment
277	7.511988°	80.418553°	
278	7.511638°	80.417215°	The boundary of the land belonging to Ath ThariQ Muslim School
279	7.511681°	80.416993°	
280	7.511759°	80.416525°	
281	7.511564°	80.415833°	The boundary of the land belonging to Mr. Shankthi Welu
282	7.511449°	80.415700°	The boundary of the land belonging to Mr.S. L. Ahamed Sherif
283	7.51345°	80.415232°	The boundary of the land belonging to Mr.M. I. M. Issadeen
284	7.511244°	80.415061°	The boundary of the land belonging to Mr. A. S. M. Lafir
285	7.511184°	80.414783°	
286	7.511146°	80.414477°	The boundary of the land belonging to Mr. T. M. Haneefa
287	7.510795°	80.414528°	The boundary of the land belonging to Mr. A. C. M. Musthari
288	7.510885°	80.414468°	The boundary of the fand belonging to Ivii. A. C. IVI. Musulari
289	7.510705°	80.414189°	The boundary of the land belonging to Mr. S. A. S. Mohammed

Serial No.	Latitudes	Longitudes	Details of Owners within limits
290	7.510727°	80.413724°	The boundary of the land belonging to Mr. N. L. M. Siyad
291	7.510902°	80.413458°	The boundary of the land belonging to Mr. S. M. Fahim
292	7.510509°	80.412832°	The boundary of the land belonging to Cemetery of Thorayaya Mosque
293	7.509828°	80.409943°	The boundary of the land belonging to Muslim Mosque
294	7.509269°	80.409658°	The boundary of the land belonging to Mr. S. M. Imran
295	7.509011°	80.408904°	The boundary of the land belonging to Mr.M. Nifran
296	7.509057°	80.408429°	The boundary of the land belonging to Mr. J. M. Masoor
297	7.508110°	80.407427°	The boundary of the land belonging to Mr. M. A. M. Jalal
298	7.507687°	80.406500°	The boundary of the land belonging to Mr.M. S. M. Umais
299	7.506775°	80.406123°	The boundary of the land belonging to Mr. A. H. M. Nasmi
300	7.506489°	80.405863°	The boundary of the land belonging to Mr. M. L. Thajudeen
301	7.506518°	80.405570°	Kowana Road
302	7.506393°	80.405520°	Starting of Kowana Road 2
303	7.506488°	80.405231°	Right side boundary of Dambulla Road
304	7.506411°	80.405102°	
305	7.506406°	80.405106°	Badagamuwa Forest
306	7.505858°	80.405245°	
307	7.505734°	80.405064°	The boundary of the land belonging to Rosy Enterprises

Designed by - DOLG Group & Kurunegala Pradeshiya Sabha A – To Kurunegala **:0.57 square Kilometers** Source - Google satalite Images & GPS Tracking PRD Road Cordinate Base line B – To Dabulla Perimeter: 6.86 kilometers PS Road Building Legend Extent: Area Dabulla Rad Development Area in kurunegala Pradeshiya Sabha m 000, 220 500 220

PRINTED AT THE DEPARTMENT OF GOVERNMENT PRINTING, SRI LANKA.